Appendix 6 – Historic Photographs of West End Avenue



Southern side of the eastern end of West End Avenue Circa 1913. Source: Postcard on Ebay.

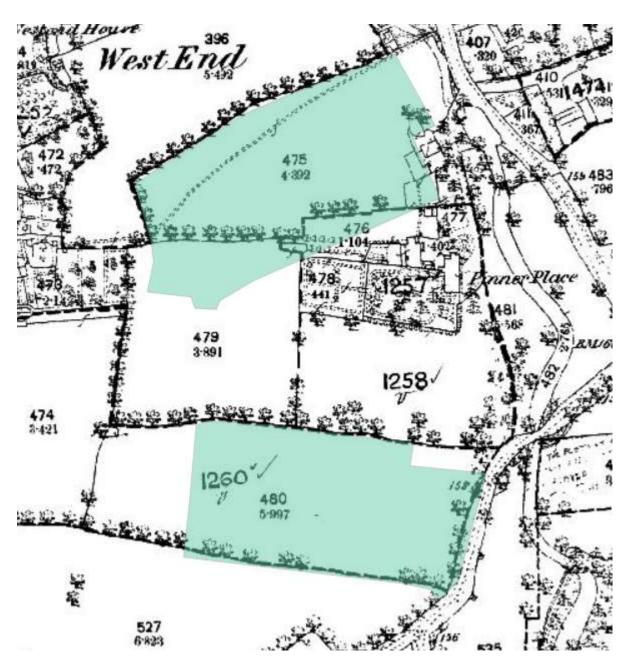


1944-1950

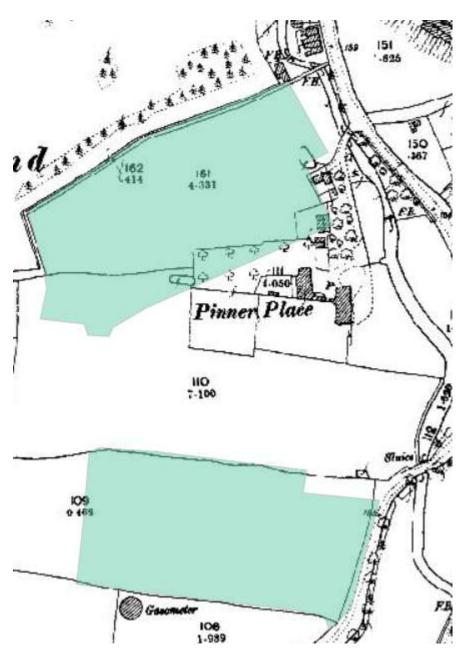


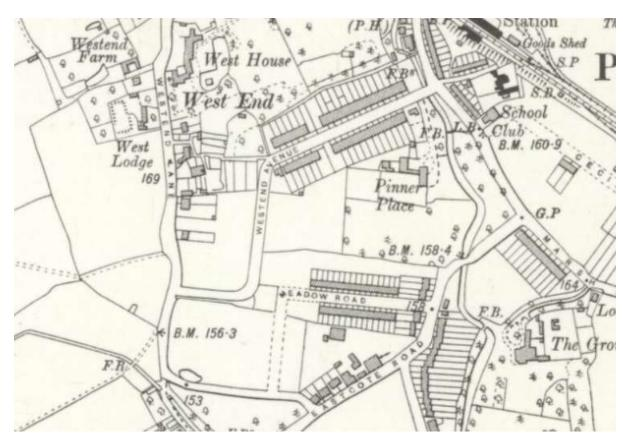
1944-1950

Appendix 7 –OS Map regression

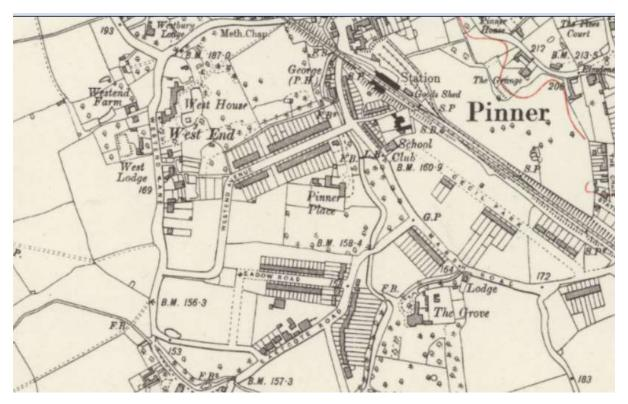


1864-1894

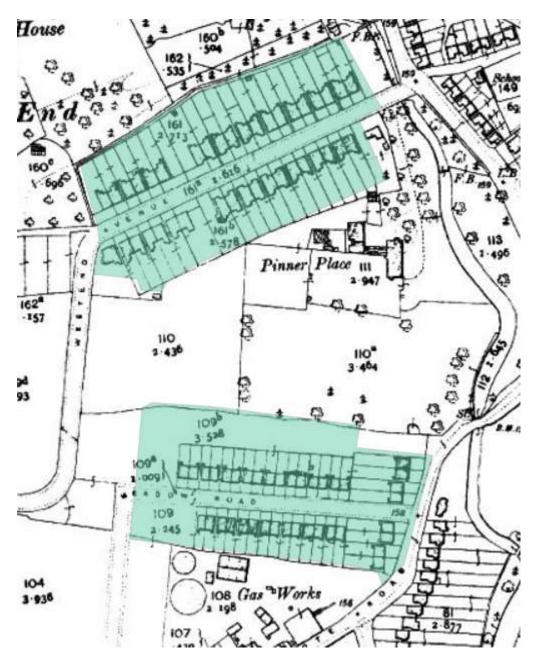




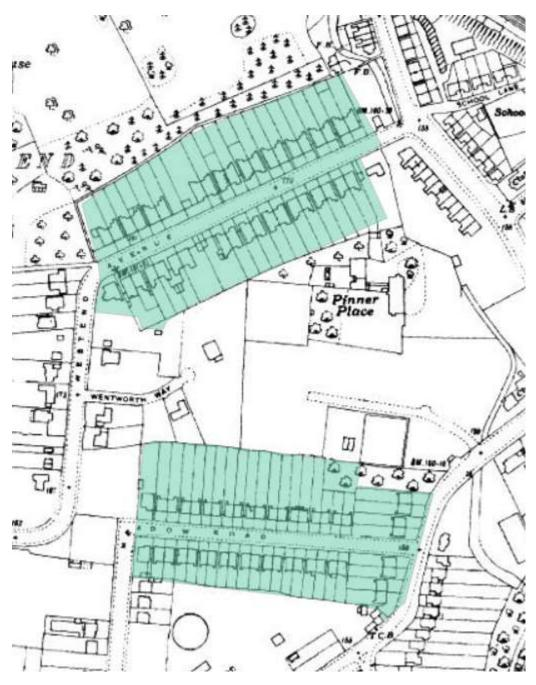
Revised 1911 and published 1916



1911 – 1913 Revised. Published 1920



1913-1914



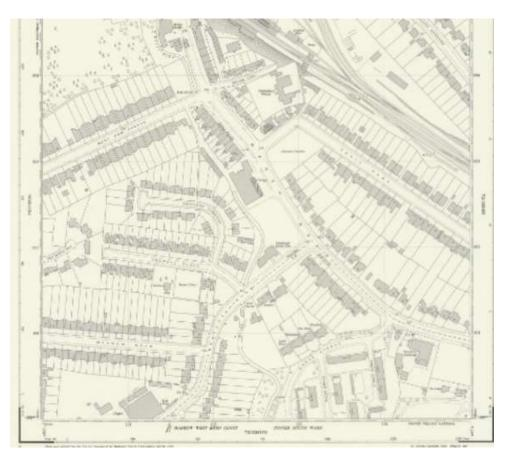
1932-1941



Revised 1938. Published 1946.



1945-1968



1959